

Csomay Farm 238 M/L Acres Wright County, IA

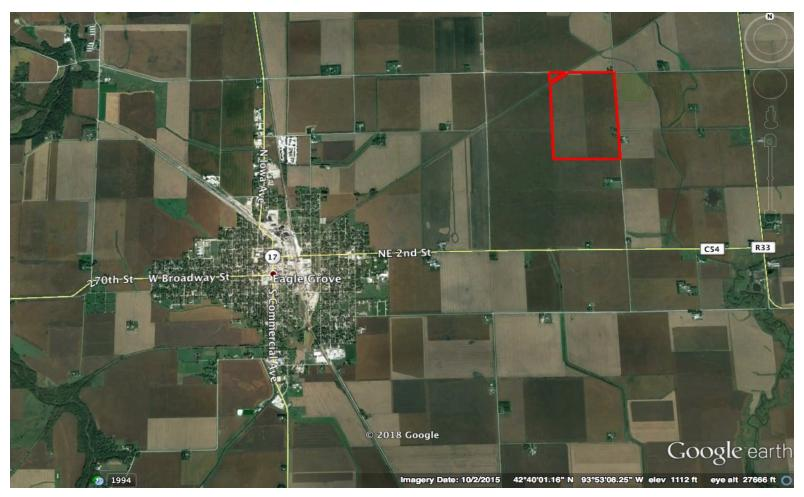
Asking \$1,666,000

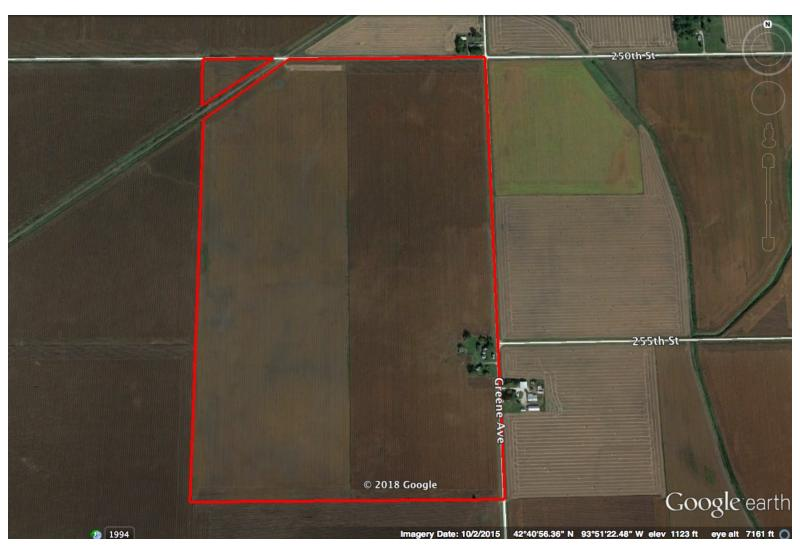
Prepared by:

KUPERLAND

AGRICULTURAL INVESTING

4672 Glass Ave St. Ansgar, IA 50472 (641) 512-6018 ben@Kuperland.com



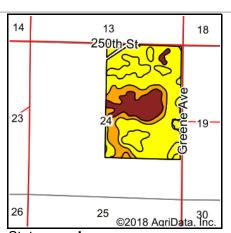


FSA Map 5/30/18, 1:21 PM

Aerial Map



Soil Map 5/30/18, 1:21 PM



State: Iowa
County: Wright
Location: 24-91N-26W
Township: Eagle Grove

Acres: **229.85**Date: **5/30/2018**

KUPERLAND





Area Symbol: IA197, Soil Area Version: 24											
Code	Soil Description	Acres	Percent of field	1.	SR2 egend	Non-Irr Class *c	*i Corn	*i Soybeans	CSR2**	CSR	NCCPI Corn
507	Canisteo clay loam, 0 to 2 percent slopes	125.15	54.4%			llw	224	65	84	78	70
55	Nicollet clay loam, 1 to 3 percent slopes	36.07	15.7%			lw	233.6	67.7	89	88	82
95	Harps clay loam, 0 to 2 percent slopes	34.79	15.1%			llw	198.4	57.5	72	62	69
90	Okoboji mucky silty clay loam, 0 to 1 percent slopes	30.73	13.4%			IIIw	177.6	51.5	55	59	75
6	Okoboji silty clay loam, 0 to 1 percent slopes	2.10	0.9%			IIIw	177.6	51.5	59	57	80
506	Wacousta silty clay loam, 0 to 1 percent slopes	1.01	0.4%			IIIw	198.4	57.5	74	74	77
Weighted Average							214.9	62.3	78.8	74.4	72.5

Soils data provided by USDA and NRCS.

^{**}IA has updated the CSR values for each county to CSR2.

^{*}i Yield data provided by the ISPAID Database version 8.1.1 developed by IA State University.

T-91-N

EAGLE GROVE PLAT

R-26-W

1

Ø

1

1

a

8

I

.

1

H

=

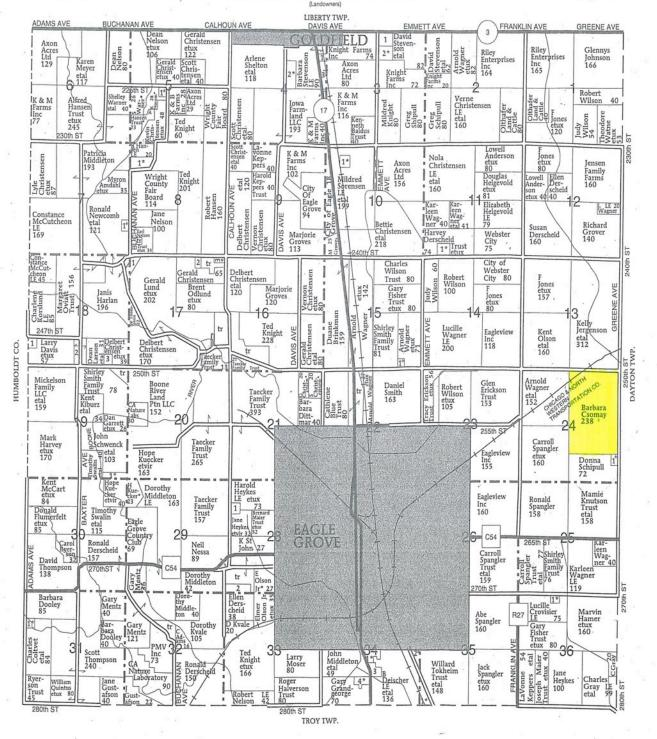
H

H

T.

1

1



EAGLE GROVE TOWNSHIP SECTION 3

- Prarie Energy
 Development LLC
- 2. Stevenson, David SECTION 4
- 1. Knight Farms Inc
- 2. Anderson, Thomas
- 3. Axon Acres Ltd SECTION 5
- 1. Bell, Brian SECTION 7
- Brooks, Timothy
 SECTION 8
- Eisentrager, Jody
 SECTION 10
- Erdman, Steven
 SECTION 11
- 1. LaRue, Alvin SECTION 15
- 1. Helgevold, Karl SECTION 17
- Nelson, Steven
 Christensen Brothers
 Inc
- 3. Christensen, Gerald SECTION 18
- Mickelson Family LLC
 Korslund, John
- 3. Shirley Smith Family

Trust SECTION 19

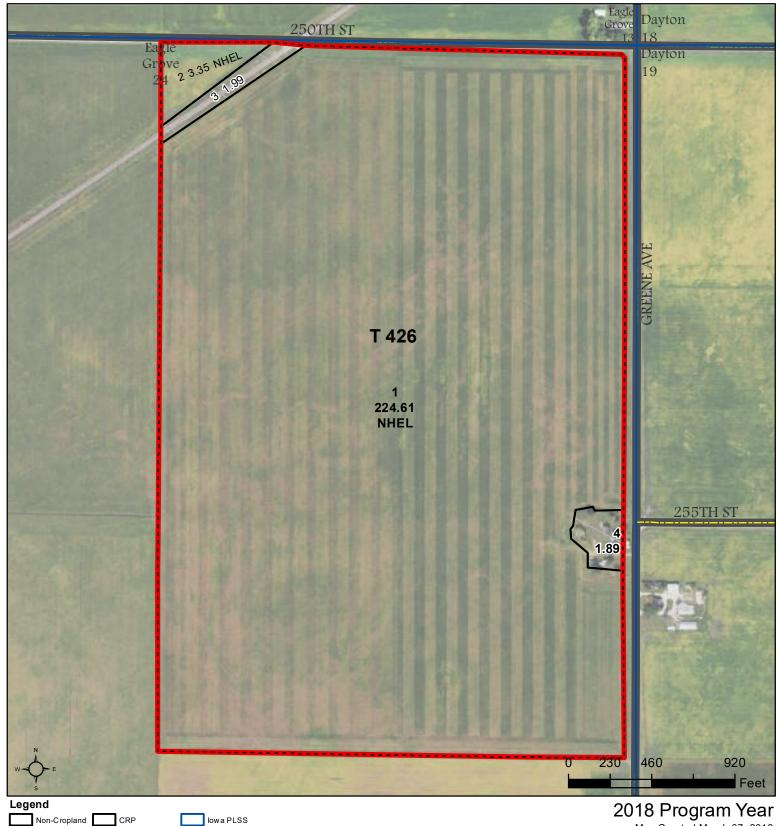
- 1. Kuecker, Hope SECTION 24
- Christensen, Michael
 SECTION 28
- 1. Taecker Family Trust
- 2. Derscheid, Ellen
 SECTION 31
 1. Coltvet, Arnold

SECTION 34

- Moser, Larry
 Tokheim Trust, Willard
- Emerson Veterinary Clinic & Hospital PC
- 4. Umthun, Mark
- SECTION 35

 1. Deischer LE, B
 SECTION 36
- Maier, Jerome

Wright County, Iowa



Wetland Determination Identifiers

Tract Boundary 🚃 lowa Roads

Restricted Use Limited Restrictions

Cropland

Exempt from Conservation

Tract Cropland Total: 227.96 acres

2018 Program Year Map Created March 07, 2018

> Farm **5903 Tract 426**

Compliance Provisions United States Department of Agriculture (USDA) Farm Service Agency (FSA) maps are for FSA Program administration only. This map does not represent a legal survey or reflect actual ownership; rather it depicts the information provided directly from the producer and/or National Agricultural Imagery Program (NAIP) imagery. The producer accepts the data 'as is' and assumes all risks associated with its use. USDA-FSA assumes no responsibility for actual or consequential damage incurred as a result of any user's reliance on this data outside FSA Programs. Wetland identifiers do not represent the size, shape, or specific determination of the area. Refer to your original determination (CPA-026 and attached maps) for exact boundaries and determinations or contact USDA Natural Resources Conservation Service (NRCS).

FARM: 5903

Iowa U.S. Department of Agriculture Prepared: 6/7/18 1:07 PM

Wright Farm Service Agency Crop Year: 2018

Report ID: FSA-156EZ Abbreviated 156 Farm Record Page: 1 of 1

DISCLAIMER: This is data extracted from the web farm database. Because of potential messaging failures in MIDAS, this data is not guaranteed to be an accurate and complete representation of data contained in the MIDAS system, which is the system of record for Farm Records.

Operator NameFarm IdentifierRecon NumberKEVIN BURRESSplit F-5292010 19197 24

Farms Associated with Operator:

4508, 4712, 4986, 5395, 5424, 6390, 6408, 6427, 6428

CRP Contract Number(s): None

Farmland	Cropland	DCP Cropland	WBP	WRP/EWP	CRP Cropland	GRP	Farm Status	Number of Tracts
231.84	227.96	227.96	0.0	0.0	0.0	0.0	Active	1
State Conservation	Other Conservation	Effective DCP Cropland	Double Cropped	MPL/FWP	Native Sod			
0.0	0.0	227.96	0.0	0.0	0.0			

ARC/PLC

ARC-IC ARC-CO PLC PLC-Default NONE CORN, SOYBN NONE NONE

Base Acreage	CTAP Tran Yield	PLC Yield	CCC-505 CRP Reduction
113.1		156	0.0
113.0		41	0.0
226.1			
	Acreage 113.1 113.0	Acreage Yield 113.1 113.0	Acreage Yield Yield 113.1 156 113.0 41

Tract Number: 426 Description: N1/2 SE1/4 & NE1/4 24 91 26 EAGLE GROVE TOWNSHIP

BIA Range Unit Number:

HEL Status: NHEL: no agricultural commodity planted on undetermined fields

Wetland Status: Wetland determinations not complete

WL Violations: None

		DCP			CRP	
Farmland	Cropland	Cropland	WBP	WRP/EWP	Cropland	GRP
231.84	227.96	227.96	0.0	0.0	0.0	0.0
State Conservation	Other Conservation	Effective DCP Cropland	Double Cropped	MPL/FWP	Native Sod	
0.0	0.0	227.96	0.0	0.0	0.0	

Crop	Base Acreage	CTAP Tran Yield	PLC Yield	CCC-505 CRP Reduction
CORN	113.1		156	0.0
SOYBEANS	113.0		41	0.0
Total Base Acres:	226.1			

Owners: BARBARA R CSOMAY ESTATE
Other Producers: JARED BURRES

May 31st 2018





May 31st 2018





May 31st 2018



